





Topics

- Overview of Flood Brief Application
- ➤ Briefing Site Functionality
- ➤ Management Site Functionality
- > Future Development





Flood Brief Overview

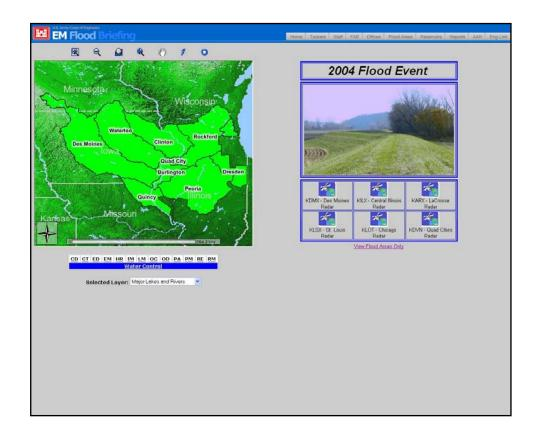
- > Present "Big Picture" View of the Event
- ➤ Provide Up-To-The-Minute Information to the Crisis Management Team (CMT)
- ➤ Disseminate Information from the Field to CMT
- ➤ Assemble Essential Elements of Information for EngLink Situation Reports
- ➤ Big Picture View of District Status
- > Allow for In depth View of Event Details
- > Save and Archive Event Information in Oracle Database





Main Briefing Page

- ➤ Interactive Map Server
 - > Flood Area Status
 - Navigation Tools
- > Status Overviews and Links
 - > Flood Areas
 - District Offices
 - Water Control
- Links
 - > Taskers
 - > Staff Directory
 - > Flood Area Engineers
 - Reports
 - > After Action Reviews
 - EngLink
- NWS Radar Links



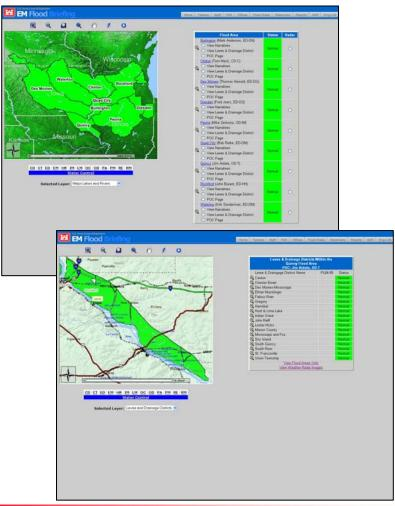
http://mvrgis.mvr.usace.army.mil/em/floodbrief





Flood Area Pages

- > Flood Area Status
 - **Zoom to Flood Area Extent**
 - View Narratives
 - View Levee and Drainage District Status
 - Link to Flood Area Web Pages
- Levee and Drainage District Status
 - Zoom to Levee DrainageDistrict

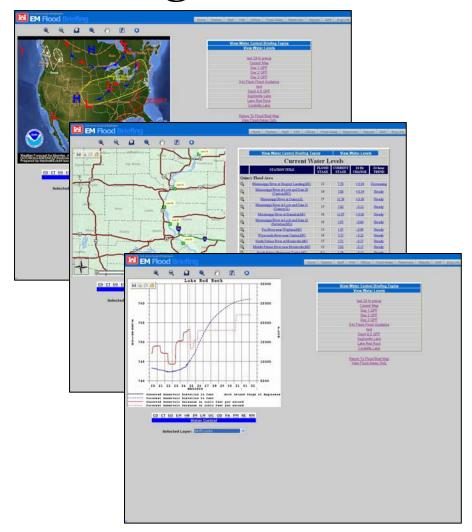






Water Control Pages

- **▶** Water Control Topics
 - Weather Conditions and Forecasts
 - Current Water Levels
 - **Reservoir Conditions**



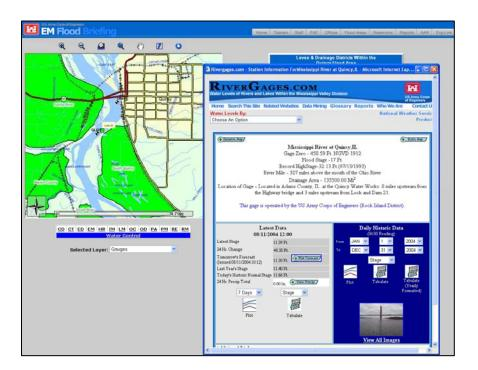




Links to RiverGages.com

- > Access Complete Gage Data
 - > From Water Levels Pages
 - Links from Gauge Locations on Map

http://www.RiverGages.com







Management Site

- > Input Briefing Data
- Data Stored in Oracle Tables
- ➤ Main Briefing Site Automatically Updated

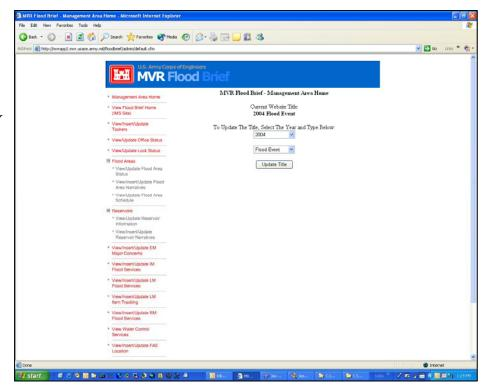
http://mvrapp2.mvr.usace.army.mil/floodbrief/admin/default.cfm





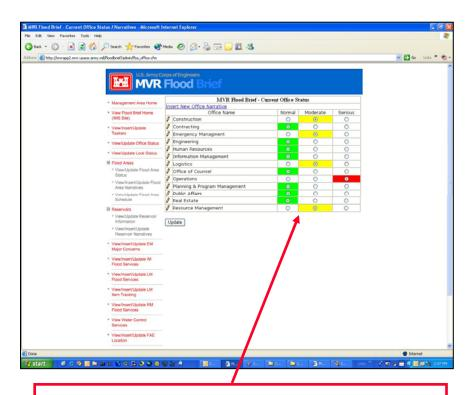
Management Site

- Management Site Controls
 Information Displayed on the
 Briefing Pages
- > Status Updates and Data Entry
 - > Flood Area Status
 - Levee Status
 - Lock Status
 - Flood Fighting Resources
 - Narratives and Photos
 - > Funding Status
- Updated Daily or as Required
- All Entries Archived in Oracle

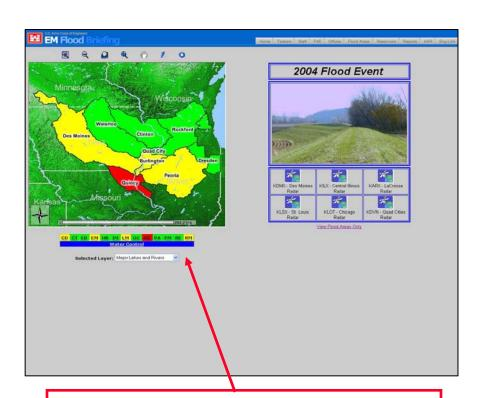








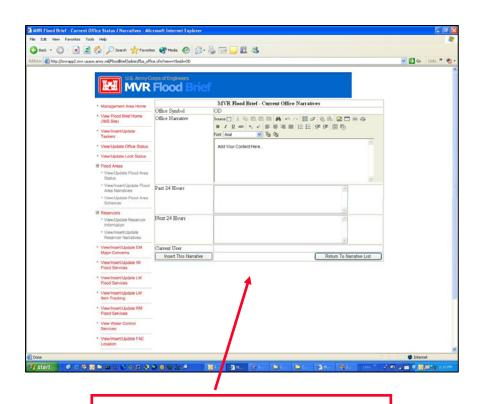
District Office Status Changes Entered in Management Page



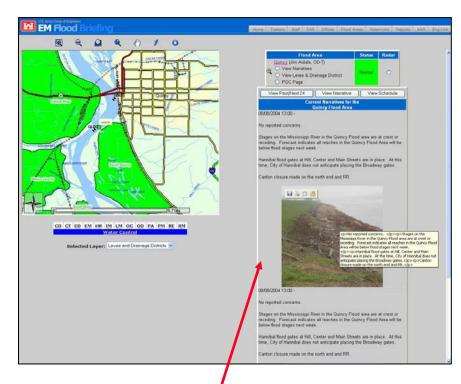
Update District Office Status On Main Briefing Page







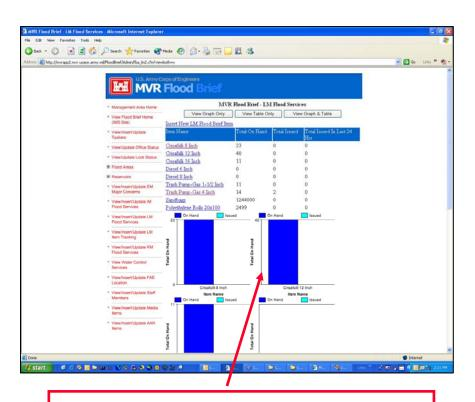
Narrative Entry Form



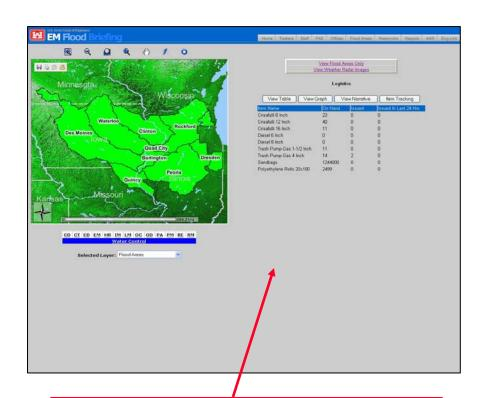
Narrative with Photo Displayed On Main Briefing Page







Logistics Data Update Form



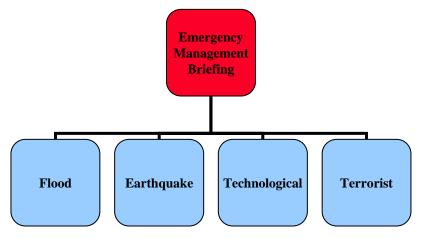
Logistics Updates Displayed On Main Briefing Page

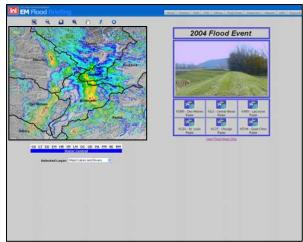




Future Development

- > Develop Briefing Applications for:
 - > Earthquake Events
 - > Technological Events
 - > Terrorist Events
- Add Real-Time Weather Data to Map Server
- Update Site with Flood Exercise / Inspection Data
- Make Application Portable to Other Districts









Questions?

